




| Application Number | Description | Primary Property Address | Legal Description | Date Application Determined | Decision | Estimated Cost of Development | Days |
|-----------------------|--|---|-------------------------|-----------------------------------|----------|----------------------------------|------|
| DA22/0072 | Single House (Outbuilding) | 6 Chieftain Crescent DUNSBOROUGH WA 6281 | Lot 47 PLAN 14244 | 25/02/2022 | Approved | \$28,000.00 | 17 |
| DA22/0036 | Single House (Additions) - Special Control Area | 16 Woodlands Way QUINDALUP WA 6281 | Lot 31 PLAN 13622 | 25/02/2022 | Approved | \$35,000.00 | 25 |
| DA22/0061 | Retrospective Change of Use - Holiday Home (Single House) - 6 People | 27 Kawana Boulevard DUNSBOROUGH WA 6281 | Lot 1433 PLAN 414510 | 25/02/2022 | Approved | \$0.00 | 15 |
| DA22/0028 | Change of Use - Holiday Home (Single House) 6 People | 2 Pinehurst Crescent DUNSBOROUGH WA 6281 | Lot 1265 PLAN 404176 | 25/02/2022 | Approved | \$0.00 | 30 |
| DA22/0026 | Chalet (Water tank) - Special Control Area | 1172 Wildwood Road YALLINGUP SIDING WA 6282 | Lot 17 SSPLN 46398 | 24/02/2022 | Approved | \$25,000.00 | 32 |
| DA21/0808 | Modified Building Envelope and Outbuilding - Special Control Area | 7 Quedjinup Drive QUEDJINUP WA 6281 | Lot 101 PLAN 21711 | 24/02/2022 | Approved | \$60,000.00 | 144 |
| DA22/0050 | Grouped Dwellings | 41 Ford Road GEOGRAPHE WA 6280 | Lot 8 DIAGRAM 27382 | 23/02/2022 | Approved | \$350,000.00 | 22 |
| DA21/0972 | Retrospective Change of Use - Holiday Home (Grouped Dwelling) - 6 People | 1/36 Stanford Drive ABBEY WA 6280 | Lot 4 STPLN 51756 | 23/02/2022 | Approved | \$0.00 | 48 |
| DA22/0007 | Change of Use - Holiday Home (Single House) - 8 People | 53 Dunsborough Lakes Drive DUNSBOROUGH WA 6281 | Lot 383 PLAN 19115 | 22/02/2022 | Approved | \$0.00 | 43 |




| Application Number | Description | Primary Property Address | Legal Description | Date Application Determined | Decision | Estimated Cost of Development | Days |
|-----------------------|--|---|---------------------|-----------------------------------|----------|----------------------------------|------|
| DA22/0018 | Change of Use - Holiday Home (Single House) - 8 People | 8 Clairault Court DUNSBOROUGH WA 6281 | Lot 125 PLAN 19369 | 22/02/2022 | Approved | \$0.00 | 23 |
| DA21/0771 | Tavern (Change of Use to Include Brewery and Additions) - Special Control Area | 1710 Caves Road DUNSBOROUGH WA 6281 | Lot 111 PLAN 230892 | 22/02/2022 | Approved | \$500,000.00 | 141 |
| DA22/0053 | Grouped Dwelling | 11 John Street ABBEY WA 6280 | Lot 1 SSPLN 72666 | 22/02/2022 | Approved | \$499,995.00 | 20 |
| DA21/1088 | Single House - Special Control Area | 4 Twine Court GEOGRAPHE WA 6280 | Lot 481 PLAN 22272 | 22/02/2022 | Approved | \$261,900.00 | 26 |
| DA21/1100 | Single House (Outbuilding) | 25 Whimbrel Way VASSE WA 6280 | Lot 72 PLAN 420029 | 22/02/2022 | Approved | \$19,700.00 | 44 |
| DA22/0003 | Single House (Jetty) - Special Control Area | 16 Gunwale Elbow GEOGRAPHE WA 6280 | Lot 124 PLAN 59251 | 22/02/2022 | Approved | \$20,000.00 | 47 |
| DA22/0017 | Single House - Special Control Area | 15 Sierra Crescent VASSE WA 6280 | Lot 127 PLAN 421707 | 22/02/2022 | Approved | \$301,766.00 | 30 |
| DA21/0988 | Grouped Dwelling | 3/982 Geographe Bay Road GEOGRAPHE WA 6280 | Lot 3 SSPLN 59671 | 22/02/2022 | Approved | \$485,279.00 | 84 |
| DA22/0002 | Grouped Dwelling | 3/264 Bussell Highway WEST BUSSELTON WA 6280 | Lot 3 SSPLN 58494 | 21/02/2022 | Approved | \$234,619.00 | 28 |




| Application Number | Description | Primary Property Address | Legal Description | Date Application Determined | Decision | Estimated Cost of Development | Days |
|-----------------------|---|---|---------------------|-----------------------------------|----------|----------------------------------|------|
| DA21/0967 | Change of Use - Holiday Home (Single House) 8 People | 38 Seascape Rise YALLINGUP WA 6282 | Lot 222 PLAN 71408 | 21/02/2022 | Approved | \$0.00 | 82 |
| DA21/1036 | Single House | 510 Geographe Bay Road | Lot 42 PLAN 7400 | 21/02/2022 | Approved | \$650,000.00 | 67 |
| DA22/0045 | Grouped Dwelling | 62 Capstan Place GEOGRAPHE WA 6280 | Lot 33 SSPLN 74194 | 21/02/2022 | Approved | \$206,985.00 | 20 |
| DA21/0924 | Modified Building Envelope, Single House and Rainwater Tank | Woodbridge Vale YALLINGUP SIDING WA 6282 | Lot 26 PLAN 41217 | 21/02/2022 | Approved | \$60,000.00 | 78 |
| DA22/0047 | Grouped Dwelling | 4/56 Gale Street WEST BUSSELTON WA 6280 | Lot 3 SSPLN 81205 | 21/02/2022 | Approved | \$490,000.00 | 21 |
| DA21/0939 | Single House (Floating Jetty) - Special Control Area | 17 Windward Green GEOGRAPHE WA 6280 | Lot 109 PLAN 59251 | 21/02/2022 | Approved | \$5,000.00 | 15 |
| DA21/0709 | Two (2) Take-away Food Outlets | 4 Birak Lane VASSE WA 6280 | Lot 105 PLAN 408157 | 21/02/2022 | Approved | \$1,250,000.00 | 176 |
| DA21/0823 | Single Dwelling (Additions/Alterations) - Special Control Area | 6A Hammond Road YALLINGUP WA 6282 | Lot 2 STPLN 38798 | 20/02/2022 | Approved | \$45,000.00 | 40 |
| DA21/1108 | Building Envelope, Single House and Water Tank - Special Control Area | 84 Dryandra Avenue YALLINGUP WA 6282 | Lot 12 PLAN 416150 | 18/02/2022 | Approved | \$498,241.00 | 26 |




| Application Number | Description | Primary Property Address | Legal Description | Date Application Determined | Decision | Estimated Cost of Development | Days |
|-----------------------|---|--|-------------------------|-----------------------------------|----------|----------------------------------|------|
| DA22/0035 | Modified Building Envelope and Water Tank - Special Control Area | 48 Koorabin Drive YALLINGUP WA 6282 | Lot 1003 PLAN 28891 | 18/02/2022 | Approved | \$20,000.00 | 25 |
| DA21/1011 | Retrospective Change of Use - Holiday Home (Grouped Dwelling) 6 People | 1/137 Gifford Road | Lot 2 SSPLN 53168 | 17/02/2022 | Approved | \$0.00 | 75 |
| DA21/1097 | Single House (Outbuilding) | 9 Callitris Crescent BROADWATER WA 6280 | Lot 617 PLAN 39578 | 16/02/2022 | Approved | \$17,129.00 | 15 |
| DA21/1109 | Modified Building Envelope and Single House (Outbuilding) - Special Control Area | 24 Caladenia Close EAGLE BAY WA 6281 | Lot 10 DIAGRAM 75653 | 15/02/2022 | Approved | \$70,000.00 | 35 |
| DA21/1071 | Single House (Convert existing Single House to Ancillary Accommodation and construct new Single House) | 67 Quindalup South Road QUINDALUP WA 6281 | Lot 310 PLAN 41324 | 14/02/2022 | Approved | \$352,800.91 | 57 |
| DA21/1063 | Ancillary Dwelling | 16 Rosemary Drive BUSSELTON WA 6280 | Lot 27 DIAGRAM 39306 | 14/02/2022 | Approved | \$157,965.45 | 60 |
| DA21/0945 | Single House (Modified Building Envelope to Accommodate Relocated Sea Container and Retrospective Conversion Outbuilding to Ancillary Accommodation) - Special Control Area | 18 Summer Brace YALLINGUP WA 6282 | Lot 102 PLAN 24226 | 14/02/2022 | Approved | \$16,000.00 | 85 |




| Application Number | Description | Primary Property Address | Legal Description | Date Application Determined | Decision | Estimated Cost of Development | Days |
|-----------------------|---|---|---------------------|-----------------------------------|----------|----------------------------------|------|
| DA21/1062 | Single House (Swimming Pool) - Special Control Area | 500 Commonage Road QUINDALUP WA 6281 | Lot 80 PLAN 54778 | 14/02/2022 | Approved | \$28,550.00 | 21 |
| DA21/0927 | Tourist Accommodation (Unrestricted Length of Stay) - (Retrospective Additions) - Special Control Area | 3/42 Bunker Bay Road NATURALISTE WA 6281 | Lot 3 STPLN 40074 | 14/02/2022 | Approved | \$100,000.00 | 30 |
| DA21/1089 | Single House | 13 Selago Avenue VASSE WA 6280 | Lot 472 PLAN 420395 | 11/02/2022 | Approved | \$296,129.00 | 10 |
| DA21/1087 | Single House, Outbuilding, Ancillary Accommodation and Rainwater Tanks - Special Control Area | 33 Forrest Beach Road WONNERUP WA 6280 | Lot 11 PLAN 15642 | 11/02/2022 | Approved | \$1,200,000.00 | 36 |
| DA21/1073 | Grouped Dwelling | 2/69 Carey Street BUSSELTON WA 6280 | Lot 2 SSPLN 76411 | 11/02/2022 | Approved | \$230,000.00 | 15 |
| DA22/0010 | Showroom (Alterations/Additions) | 22A Bussell Highway WEST BUSSELTON WA 6280 | Lot 178 PLAN 408348 | 10/02/2022 | Approved | \$15,000.00 | 30 |
| DA21/0730 | Single House (Carport) | 23 Keel Retreat GEOGRAPHE WA 6280 | Lot 511 PLAN 22448 | 10/02/2022 | Approved | \$10,000.00 | 129 |
| DA22/0060 | Single House (Outbuilding) | 68 Everwood Glade AMBERGATE WA 6280 | Lot 94 PLAN 45238 | 10/02/2022 | Approved | \$25,660.00 | 7 |




| Application Number | Description | Primary Property Address | Legal Description | Date Application Determined | Decision | Estimated Cost of Development | Days |
|-----------------------|--|---|--------------------------|-----------------------------------|----------|----------------------------------|------|
| DA21/0898 | Single House - Special Control Area | 26 Spinnaker Boulevard GEOGRAPHE WA 6280 | Lot 723 PLAN 23691 | 10/02/2022 | Approved | \$650,000.00 | 94 |
| DA21/0997 | Change of Use - Holiday Home (Single House) - 6 People | 251 Bussell Highway WEST BUSSELTON WA 6280 | Lot 100 DIAGRAM 86589 | 10/02/2022 | Approved | \$0.00 | 67 |
| DA21/0934 | Single House (Additions) Special Control Area | 21 Bream Quadrant GEOGRAPHE WA 6280 | Lot 111 PLAN 36861 | 10/02/2022 | Approved | \$150,000.00 | 91 |
| DA21/1084 | Single House (Outbuilding) - Special Control Area | 75 Ballarat Road WONNERUP WA 6280 | Lot 4 DIAGRAM 62184 | 10/02/2022 | Approved | \$80,000.00 | 32 |
| DA22/0049 | Single House (Swimming Pool) - Special Control Area | 234 Kookaburra Way VASSE WA 6280 | Lot 85 DIAGRAM 72907 | 9/02/2022 | Approved | \$45,000.00 | 7 |
| DA22/0048 | Single House - (Outbuilding) | 14 Norman Road BROADWATER WA 6280 | Lot 39 PLAN 7178 | 9/02/2022 | Approved | \$20,000.00 | 7 |
| DA22/0031 | Single House (Outbuilding) - Special Control Area | 80 Whitemoss Drive VASSE WA 6280 | Lot 345 PLAN 38075 | 8/02/2022 | Approved | \$12,000.00 | 12 |
| DA22/0032 | Single House (Outbuilding) | 14 Whimbrel Way VASSE WA 6280 | Lot 80 PLAN 420029 | 8/02/2022 | Approved | \$38,000.00 | 13 |
| DA21/1043 | Modified Building Envelope and Single House - (Additions) - Special Control Area | 66 Cornerstone Way QUEDJINUP WA 6281 | Lot 19 PLAN 74289 | 8/02/2022 | Approved | \$50,000.00 | 42 |




| Application Number | Description | Primary Property Address | Legal Description | Date Application Determined | Decision | Estimated Cost of Development | Days |
|-----------------------|---|---|-------------------------|-----------------------------------|----------|----------------------------------|------|
| DA22/0015 | Change of Use - Holiday Home (Single House) - 8 People | 34 Indooroopilly Crescent | Lot 506 PLAN 43632 | 8/02/2022 | Approved | \$0.00 | 22 |
| DA21/1090 | Single House and Water Tank - Special Control Area | 85 Chain Avenue MARYBROOK WA 6280 | Lot 60 PLAN 55415 | 7/02/2022 | Approved | \$950,000.00 | 41 |
| DA22/0021 | Change of Use - Holiday Home (Single House) - 6 People | 23 Bandon Loop DUNSBOROUGH WA 6281 | Lot 1305 PLAN 404548 | 7/02/2022 | Approved | \$0.00 | 19 |
| DA21/1052 | Change of Use - Holiday Home (Single House) 6 People | 7 Newquay Terrace DUNSBOROUGH WA 6281 | Lot 114 PLAN 418844 | 7/02/2022 | Approved | \$0.00 | 23 |
| DA21/1078 | Single House (Outbuildings) - Special Control Area | 1012 Cape Naturaliste Road NATURALISTE WA 6281 | Lot 302 PLAN 251200 | 7/02/2022 | Approved | \$12,000.00 | 27 |
| DA21/1008 | Single House (Additions) - Special Control Area | 12 Bernier Retreat GEOGRAPHE WA 6280 | Lot 11 PLAN 40667 | 4/02/2022 | Approved | \$150,000.00 | 64 |
| DA22/0037 | Single House (Lift Addition) - Special Control Area | 364 Geographe Bay Road QUINDALUP WA 6281 | Lot 29 PLAN 17005 | 4/02/2022 | Approved | \$50,000.00 | 9 |
| DA21/0818 | Three Chalets - Special Control Area | 12 Canal Rocks Road YALLINGUP WA 6282 | Lot 800 PLAN 40410 | 4/02/2022 | Approved | \$200,000.00 | 101 |
| DA22/0034 | Single House (Outbuilding) | 27 Dawson Avenue ABBEY WA 6280 | Lot 77 DIAGRAM 35653 | 4/02/2022 | Approved | \$35,000.00 | 11 |



| Application Number | Description | Primary Property Address | Legal Description | Date Application Determined | Decision | Estimated Cost of Development | Days |
|-----------------------|--|---|-------------------------|-----------------------------------|----------|----------------------------------|------|
| DA22/0013 | Single House (Outbuilding) | 13 Whimbrel Way | Lot 69 PLAN 420029 | 4/02/2022 | Approved | \$38,000.00 | 22 |
| | | VASSE WA 6280 | | | | | |
| DA21/1076 | Single House | 120 Gifford Road | Lot 101 PLAN 7393 | 4/02/2022 | Approved | \$400,000.00 | 45 |
| | | DUNSBOROUGH WA 6281 | | | | | |
| DA21/1115 | Single House (Patio)- Special Control Area | 36 Howson Rise YALLINGUP WA 6282 | Lot 221 PLAN 33315 | 3/02/2022 | Approved | \$8,750.00 | 24 |
| DA21/1047 | Single House (Carport) - Special Control Area | 407 Sheoak Drive YALLINGUP WA 6282 | Lot 118 PLAN 39416 | 3/02/2022 | Approved | \$45,000.00 | 25 |
| DA21/1033 | Single House | 6 Gurnard Loop KEALY WA 6280 | Lot 1446 PLAN 407112 | 3/02/2022 | Approved | \$406,010.00 | 52 |
| DA22/0008 | Single House (Outbuilding) | 44 Cockatoo Loop VASSE WA 6280 | Lot 25 PLAN 410800 | 3/02/2022 | Approved | \$19,990.00 | 23 |
| DA21/0931 | Change of Use - Holiday Home (Single House) 10 People | 127 Endicott Loop DUNSBOROUGH WA 6281 | Lot 10 PLAN 19482 | 3/02/2022 | Approved | \$0.00 | 88 |
| DA22/0001 | Change of Use - Holiday Home (Single House) 5 People | 54 David Drive GEOGRAPHE WA 6280 | Lot 113 PLAN 14540 | 3/02/2022 | Approved | \$0.00 | 28 |
| DA21/1080 | Single House | 14 Armstrong Place DUNSBOROUGH WA 6281 | Lot 71 DIAGRAM 69969 | 3/02/2022 | Approved | \$617,284.00 | 43 |



| Application Number | Description | Primary Property Address | Legal Description | Date Application Determined | Decision | Estimated Cost of Development | Days |
|-----------------------|--|--|--------------------------|-----------------------------------|----------|----------------------------------|------|
| DA21/1074 | Motor Vehicle, Boat or Caravan Sales (Signage) | 12 Bussell Highway WEST BUSSELTON WA 6280 | Lot 144 PLAN 27202 | 2/02/2022 | Approved | \$32,969.00 | 45 |
| DA21/1099 | Change of Use - Holiday Home (Single House) 6 people | 39A High Street WEST BUSSELTON WA 6280 | Lot 174 PLAN 59488 | 2/02/2022 | Approved | \$0.00 | 36 |
| DA21/1095 | Single House - Special Control Area | 18 Headstay Cove GEOGRAPHE WA 6280 | Lot 43 PLAN 57392 | 2/02/2022 | Approved | \$428,198.18 | 42 |
| DA21/1065 | Change of Use from Office to Recreation - Private (Pilates Studio and Signage) | 5/62 Kent Street BUSSELTON WA 6280 | Lot 7 STPLN 8678 | 2/02/2022 | Approved | \$0.00 | 2 |
| DA21/0805 | Warehouse/Storage and Recreation - Private (Two Units) | 10 Trumper Drive BUSSELTON WA 6280 | Lot 157 PLAN 20856 | 1/02/2022 | Approved | \$350,000.00 | 114 |
| DA21/0957 | Two Grouped Dwellings | 5 Waterville Road DUNSBOROUGH WA 6281 | Lot 103 PLAN 405106 | 1/02/2022 | Approved | \$0.00 | 77 |
| DA21/0268 | Childcare Centre (Additions and increase to number of children to 60) | 47 Hadfield Avenue WEST BUSSELTON WA 6280 | Lot 643 DIAGRAM 89752 | 1/02/2022 | Approved | \$200,000.00 | 289 |
| DA21/1037 | Single House | 3 Stylaster Circuit VASSE WA 6280 | Lot 479 PLAN 420395 | 1/02/2022 | Approved | \$231,441.00 | 50 |
| DA21/1035 | Modified Building Envelope and Single House (Studio) - Special Control Area | 150 Nukkigup Loop YALLINGUP WA 6282 | Lot 13 PLAN 41565 | 1/02/2022 | Approved | \$30,000.00 | 49 |



| Application Number | Description | Primary Property Address | Legal Description | Date Application Determined | Decision | Estimated Cost of Development | Days |
|-----------------------|---|--|-------------------------|-----------------------------------|------------|----------------------------------|------|
| DA21/1094 | Change of Use - Holiday Home (Single House) 8 People | 1 Ollis Street QUINDALUP WA 6281 | Lot 11 DIAGRAM 46866 | 1/02/2022 | Approved | \$0.00 | 35 |
| DA21/1092 | Single House (Fence) - Special Control Area | 4 Vincent Street DUNSBOROUGH WA 6281 | Lot 7 PLAN 9656 | 1/02/2022 | Approved | \$6,000.00 | 41 |
| DA21/1070 | Change of Use - Holiday Home (Single House) - 8 People | 236 Geographe Bay Road QUINDALUP WA 6281 | Lot 47 PLAN 7535 | 1/02/2022 | Approved | \$0.00 | 44 |
| Subdivision Appl | cations | <u> </u> | | | | | |
| WAPC21/0072 | Subdivision (Residential - 89 Lots + Balance Lot) | 59 Ford Road GEOGRAPHE WA 6280 | Lots: 9 & 66 | 24/02/2022 | NotSupport | \$0.00 | 65 |
| WAPC21/0072 | Subdivision (Residential - 89 Lots + Balance Lot) | GEOGRAPHE WA 6280 | Lot 9502 PLAN 418698 | 24/02/2022 | NotSupport | \$0.00 | 65 |
| WAPC22/0002 | Subdivision (Residential & Reserve- 2 Lots) | 96 Bunker Bay Road NATURALISTE WA 6281 | Lot 1 DIAGRAM 16993 | 18/02/2022 | Support | \$0.00 | 38 |
| WAPC21/0070 | Subdivision (Rural Residential Zone - 5 Lots) | 894 Commonage Road YALLINGUP WA 6282 | Lot 4069 PLAN 166591 | 10/02/2022 | Support | \$0.00 | 53 |
| WAPC22/0006 | Subdivision (Rural - 2 Lots) | 540 Jindong-Treeton Road KALOORUP WA 6280 | Lot 2 DIAGRAM 79019 | 10/02/2022 | Support | \$0.00 | 24 |
| WAPC22/0005 | Amalgamation (Residential - 2 Lots to 1 Lot) | 440 Caves Road SIESTA PARK WA 6280 | Lot 36 DIAGRAM 23925 | 1/02/2022 | Support | \$0.00 | 20 |

